Creating our futures

ECTP-CEU

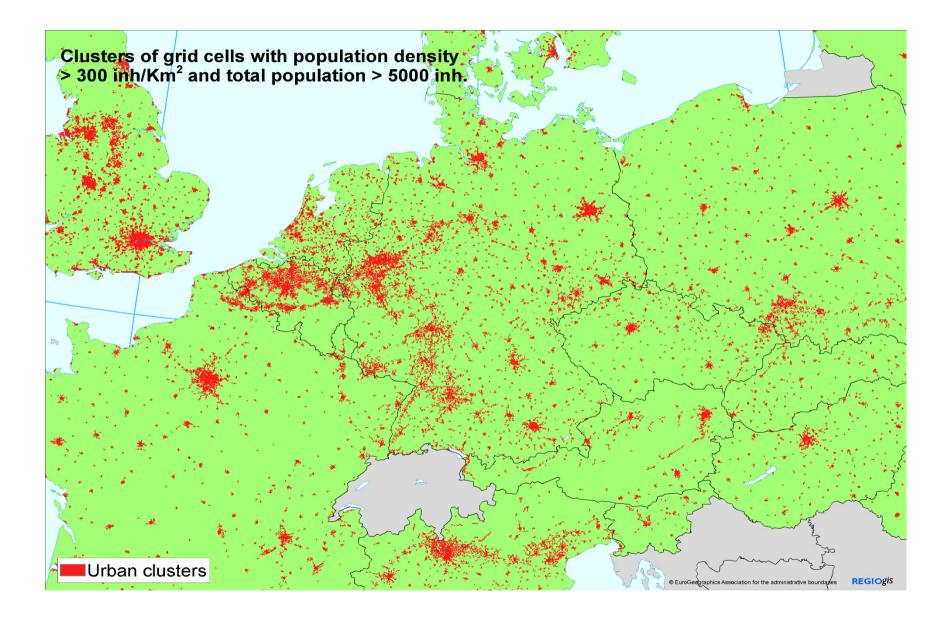
European Council of Spatial Planners Conseil européen des Urbanistes





Enhancing spatial efficiency in urbanized areas

Leuven, OPEK, October 6 2017



European urban regions face huge challenges

...Just a few

- Changing mobility needs and infrastructures
- Quality of living environments (health, pollution, safety, ageing, ...)
- Digitally driven economies
- Governance (models, relations, ...) in complex urban regions





mobility and space

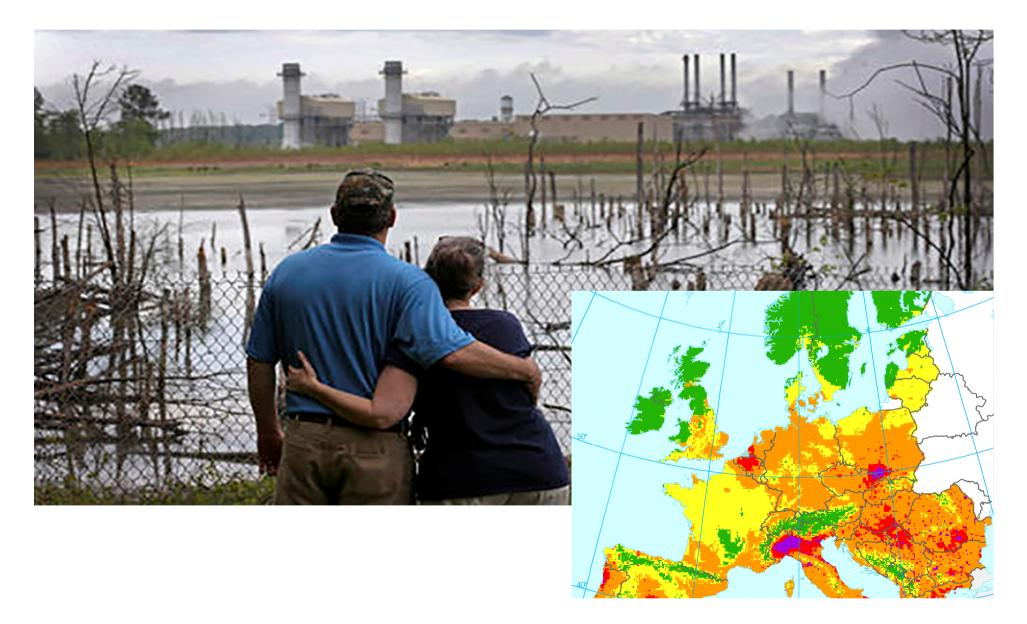
- mobility is a *derived demand*
- mobility is therefore defined by land use (effectiveness): it has a big impact on mobility's ability to be efficient in carrying out that mission (density, compact design,...)
- mobility and land use must be part of an integrated approach to be sustainable

Can efficiency of both spatial planning and mobility be enhanced?



Need for a an integrated spatial mobility vision

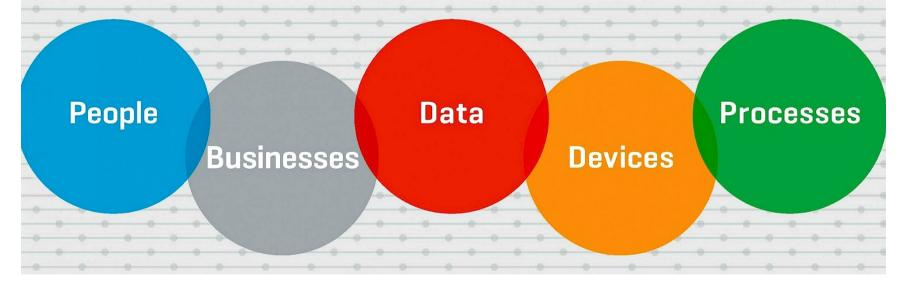
Qualitative living environments



Digital economy

What is the digital economy?

It's the economic activity resulting from the billions of online connections among:





The Six Figure Mentors is an exclusive, private, Digital Marketing System & Community by Digital Experts Academy





Governance



How to deal with complexity ?

Governance issues

Reality

- Many cities dealing with changing roles and declining possibilities, having limited experiences and capacities
- Every European town, city or region has to deal with 'big issues' such as transport and mobility, economic transition, migration, ...etc.
- Inter city and inter regional cooperation still weak
- Strong Real Estate driven urban development

Governance issues

Reality

- Liveability/quality of life not (always) the prime target, social policy under threat
- No idea what to do with the digital era and the effect on spatial development
- Weak coordination and integration
- Difficulties linking up scales

Governance issues

Solutions

- Regional development coalitions (France, Italy, Portugal, ...), and how to deal with polycentrism (Flanders, Ruhrgebiet)?
- Longer term coherent spatial development processes, based on a three tier methodology

1. a coherent and sustainable long term spatial vision

2. creation and application of concrete instruments (like f.i. development plans, specific funds, ...)

3. an effective on-the-field implementation (budget)

Enhancing spatial efficiency in complex urban regions

- Specific condition
- Layers of complexities
- Interplay of different functional structures
- Density open space
- Diversity
- Need for coordination
- Many powerful players

How to work on an integrated approach enhancing spatial efficiency ?

Central questions

- What kind of tools are being developed in order to enhance spatial efficiency for strong and coherent urbanized regions?
- 2. Are all instruments successful and what is possibly colateral damage ?
- 3. What role spatial planners can play (and not play) ?
- 4. How can spatial efficiency be best governed ?